# Railway Architecture

# Railway Architecture

John A Ives Dip Arch RIBA AABC

















































SCALE 1:50

DRAWN DS

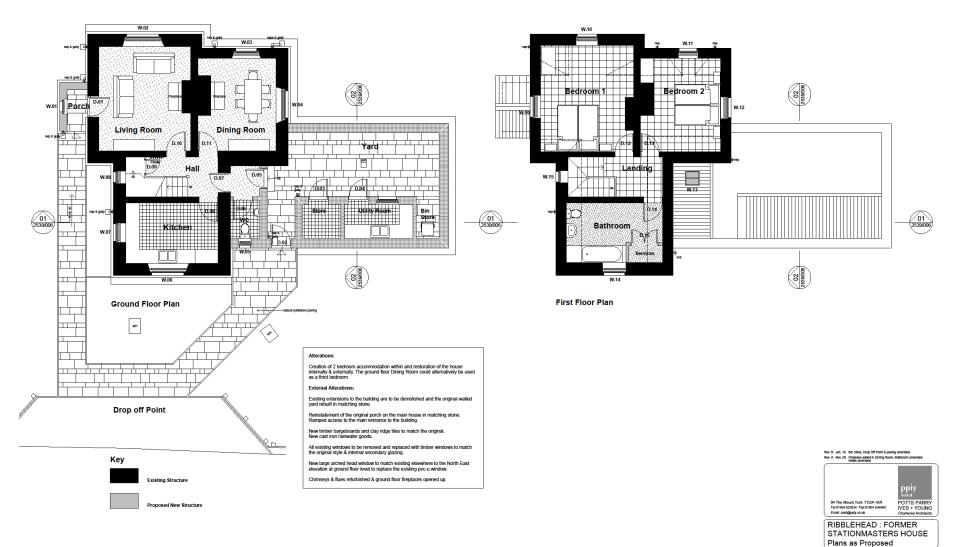
DATE Oct. 09

REV

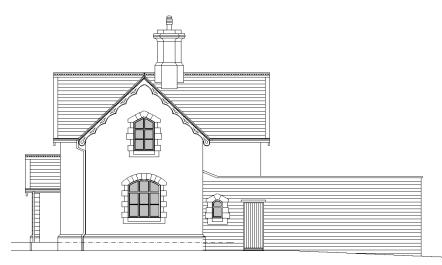
в

2539/004

All Drawings Copyright of PPTY Limits







North East Elevation



# South West Elevation

## Alterations:

Creation of 2 bedroom accommodation within and restoration of the house internally & externally. The ground floor Dining Room could alternatively be used as a third bedroom.

## External Alterations:

Existing extensions to the building are to be demolished and the original walled yard rebuilt in matching stone.

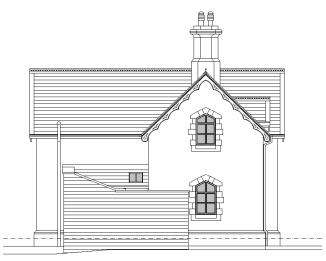
Reinstatement of the original porch on the main house in matching stone. Ramped access to the main entrance to the building.

New timber bargeboards and clay ridge tiles to match the original. New cast iron rainwater goods.

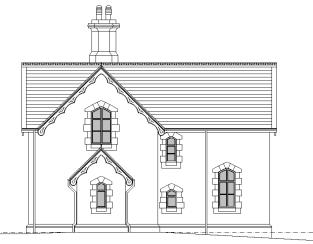
All existing windows to be removed and replaced with timber windows to match the original style & internal secondary glazing.

New large arched head window to match existing elsewhere to the North East elevation at ground floor level to replace the existing pvc-u window.

Chimneys & flues refurbished & ground floor fireplaces opened up.



North West Elevation



South East Elevation




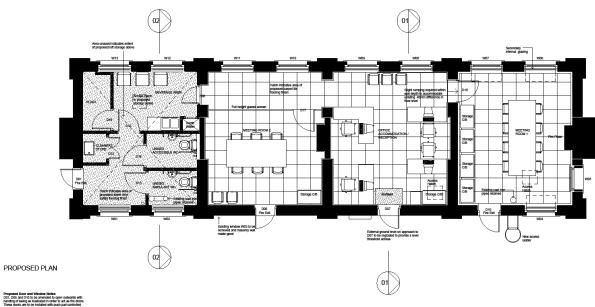


All Drawings Copyright of PPTY Limit









Proposed D01, D05 handing of swing as ill These doors are to be automatic opening me be amended to open o nat controllad automatic

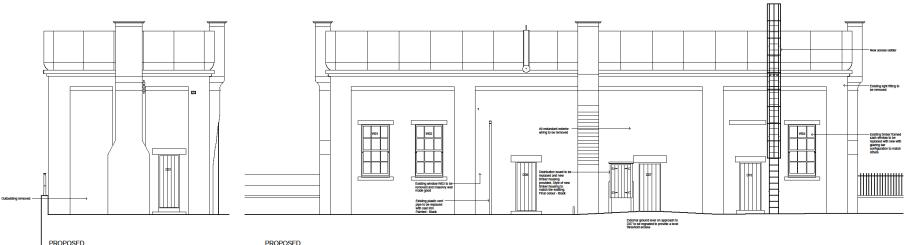
WD3 to be removed and masonry wall WD2, W12 and W13 to be retained. WI WD5, W10, W10, and W11 to be replac sath windows with gizart par configure retained windows. All window openings secondary internal gizarto. Secondary W12 and W13 to have obscure gizss. I consider a with Internal Internal tables to to wed and masonry wall made goo WD1\_WD2 provideo w natural light

> POTTS PARRY IVES + YOUNG Chartered Architects 94 The Mount. York. YO24 - 1AR Tel: 01904 623034 Fax: 01904 634869 E-Mail: post @ pply-architects. co. uk HUDDERSFIELD STATION WATER TOWER Plan as Proposed SCALE 1:50 DATE JAN 10 DRAWN NAV/AB REV A 2094/10

revines Bitletly Copyright of PP1

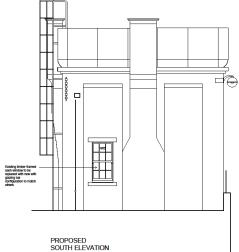
Rev. A Apr. 10 Access ramp removed, external ground level reg

NORTH









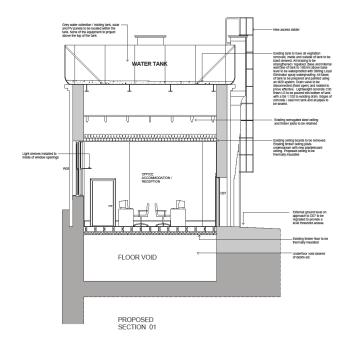


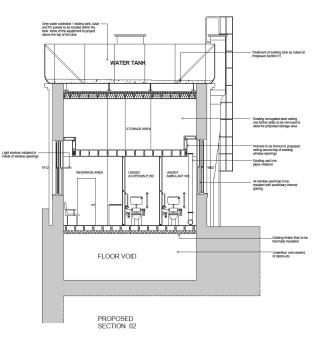


PROPOSED EAST ELEVATION



SCALE 1:50 DATE JAN 10 DRAWN NAV/AB Α 2094/11









































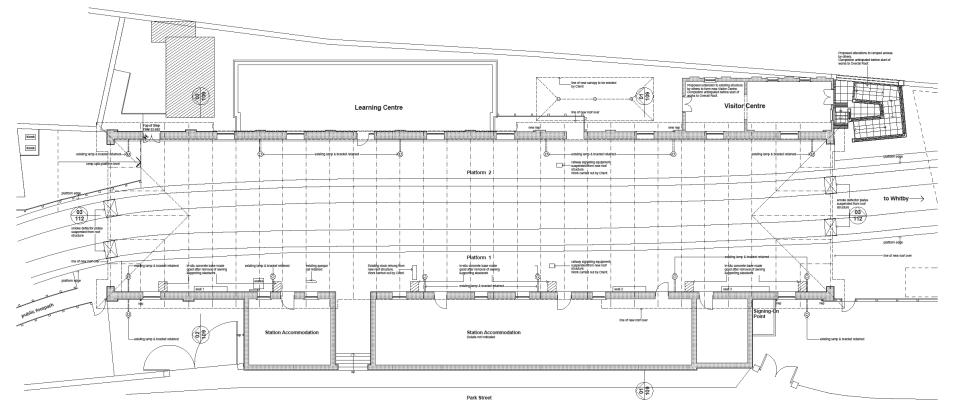












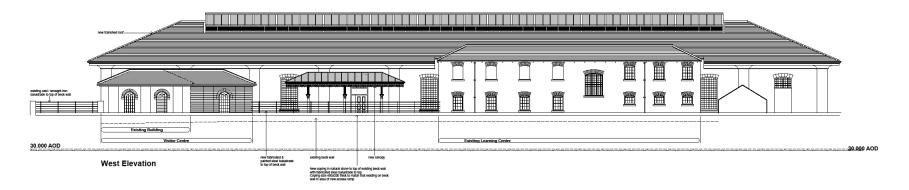


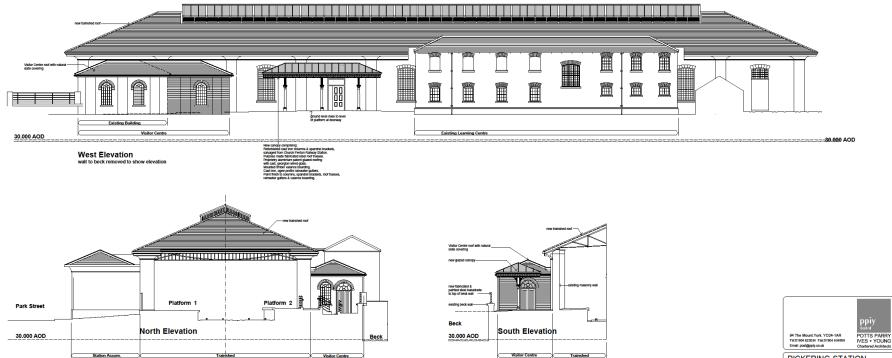
А

DRAWN DS

2526/111

All Drawings Copyright of PP1r Limite







All Drawings Copyright

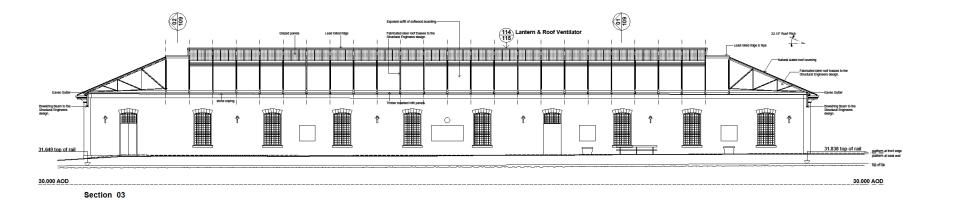
DRAWN DS



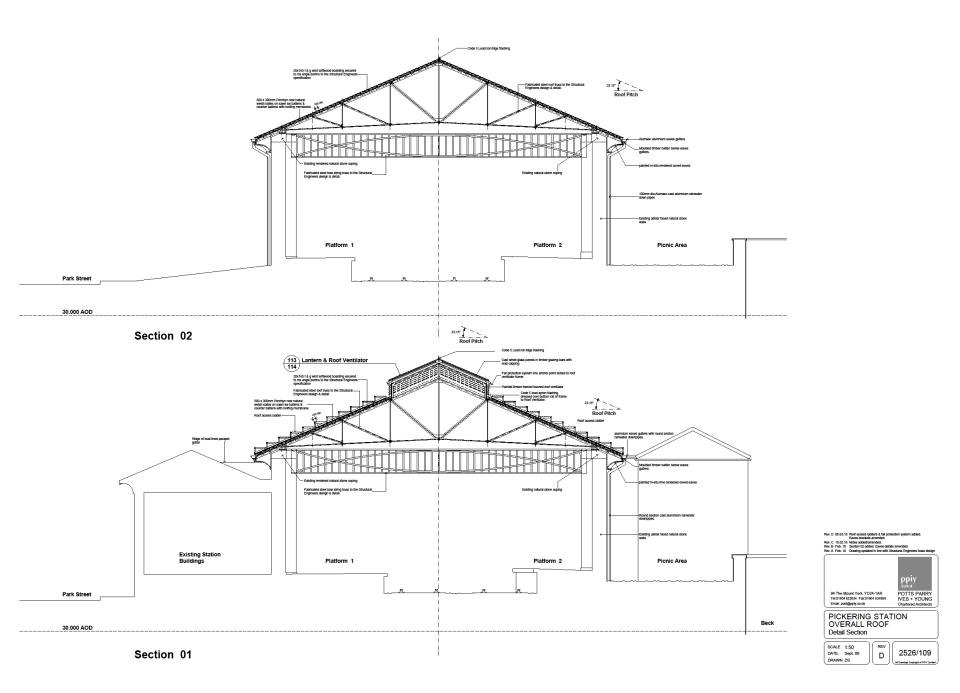



























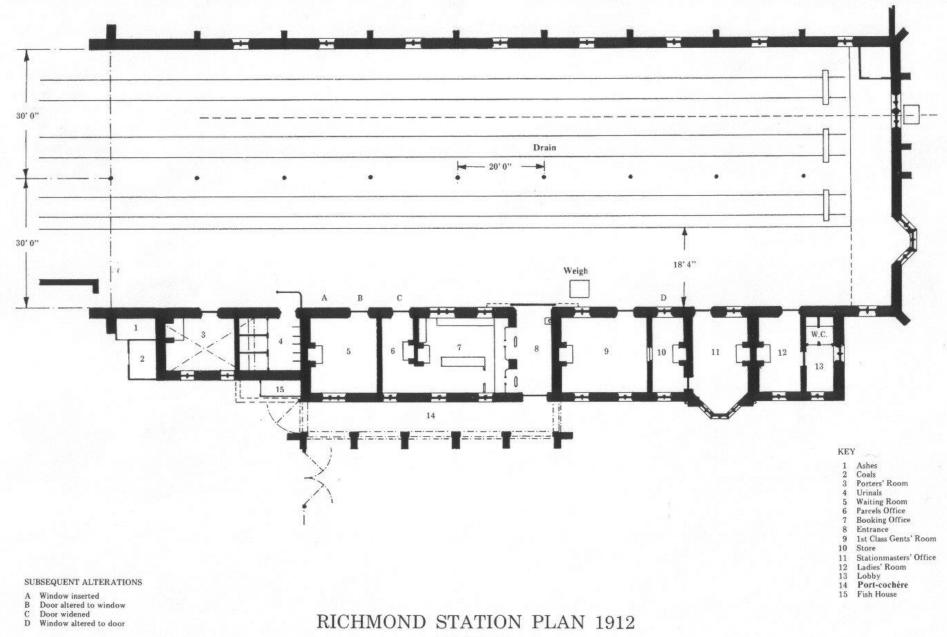
SCRUTON

Pears










<sup>(</sup>Half Scale)





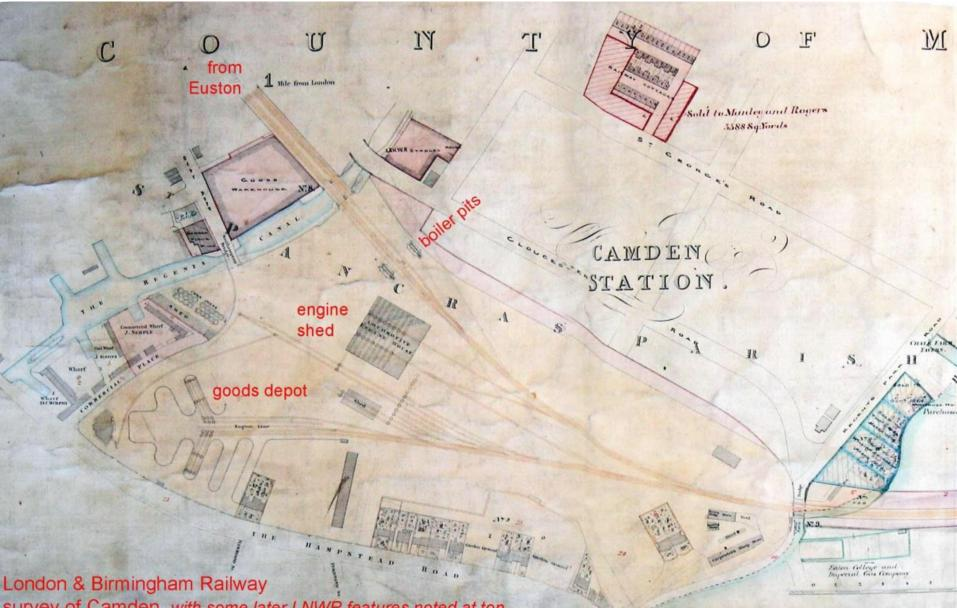












survey of Camden with some later LNWR features noted at top.

